

MINISTRY OF ECOLOGY AND NATURAL RESOURCES OF THE REPUBLIC OF KAZAKHSTAN RSE «KAZHYDROMET»

SCIENTIFIC RESEARCH CENTER

CASPIAN SEA WEEKLY BULLETIN №34

25 August, 2023, Friday




Fig. 1 NAGA/GSFC space images of the Caspian Sea, August, 23, 2023

FORECAST OF LEVEL AND SURGE PHENOMENA IN THE NORTHERN PART OF THE CASPIAN SEA AUGUST 24-29, 2023

SEA LEVEL.

In the period the sea level is expected to fluctuate around the mark of minus 28.79 m BS. The range of fluctuations in sea level is from minus 28.53 m to minus 29.23 m.

Figure 2 shows a graph of predicted sea level values at various points in the northern part of the Caspian Sea.

SURGERY PHENOMENA.

In the Peshnoy area, Isl. Kulaly, isl. Tyuleniy, Zhanbay, Karaton, Kalamkas surge events are **not expected**, sea level fluctuations will **not exceed 13 cm.**

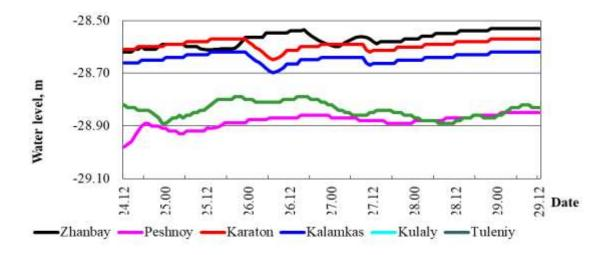


Fig .2 Forecast of sea level in the points of the Northern Caspian

FORECAST OF LEVEL AND SURGE PHENOMENA IN THE MIDDLE PART OF THE CASPIAN SEA ON AUGUST 24-29, 2023

SEA LEVEL.

In the period the sea level is expected to fluctuate around the mark of minus 29.01 m BS. The range of fluctuations in sea level is from minus 28.67 m to minus 29.38 m.

Figure 3 shows a graph of the predicted sea level values at various points in the Middle part of the Caspian Sea.

SURGERY PHENOMENA.

In the area of Fort-Shevchenko, Aktau, Fetisovo and Makhachkala, surge events are **not expected**, sea level fluctuations will **not exceed 11 cm**.

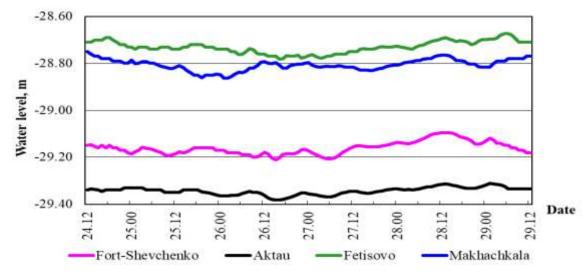


Fig .3 Forecast of sea level in the points of the Middle Caspian

FORECAST VALUES OF SEA LEVEL FLUCTUATIONS AT VARIOUS POINTS OF THE KAZAKHSTANI COAST

Point name	Maximum		Minimum		Average		
1 Onit name	Level,	date, time,	Level,	date, time,	Level,		
	sm	GMT^*	sm	GMT^*	sm		
	(m BS)		(m BS)		(m BS)		
Northern Part							
7711	-53	2023/08/28 22:00:00	-62	2023/08/24 12:00:00	-57		
Zhanbay	(-28,53)	22.00.00	(-28,62)	12.00.00	(-28,57)		
Peshnoy	-85	2023/08/29	-98	2023/08/24	-88		
	(-28,85)	01:00:00	(-28,98)	12:00:00	(-28,88)		
Karaton	-57	2023/08/25	-65	2023/08/26	-59		
	(-28,57)	13:00:00	(-28,65)	07:00:00	(-28,59)		
Kalamkas	-62	2023/08/25	-70	2023/08/26	-64		
	(-28,62)	13:00:00	(-28,70)	07:00:00	(-28,64)		
Kulaly	-115	2023/08/24	-123	2023/08/27	-120		
	(-29,15)	12:00:00	(-29,23)	10:00:00	(-29,20)		
T1	-79	2023/08/25	-89	2023/08/24	-84		
Tyuleny	(-28,79)	20:00:00	(-28,89)	23:00:00	(-28,84)		
Middle Part							
Fort-	-110	2023/08/28	-121	2023/08/26	-116		
Shevchenko	(-29,10)	09:00:00	(-29,21)	15:00:00	(-29,16)		
Aktau	-131	2023/08/28	-138	2023/08/26	-134		
	(-29,31)	13:00:00	(-29,38)	14:00:00	(-29,34)		
Fetisovo	-67	2023/08/29	-78	2023/08/26	-73		
	(-28,67)	05:00:00	(-28,78)	16:00:00	(-28,73)		
Makhachkala	-75	2023/08/24	-86	2023/08/25	-81		
	(-28,75)	12:00:00	(-28,86)	19:00:00	(-28,81)		

GMT* - Greenwich Mean Time

SEA LEVEL REVIEW 17 – 23 August, 2023

In the northern part of the Caspian Sea, according to operational data from marine stations of Kazhydromet: Peshnoy, Kulaly island and Roshydromet (isl. Tyuleniy), the average sea level corresponded to minus 28.86 m, the maximum minus 28.46 m, the minimum minus 29.18 m.

According to the operational data of the sea stations of Kazhydromet: Fort-Shevchenko, Aktau, Fetisovo and Roshydromet (Makhachkala), the average value of the level of the Caspian Sea, in its deep part, corresponded to minus 28.99 m, the maximum minus 28.69 m, the minimum minus 29.35 m.

CRITERIA OF DANGER OF THE STORM SURGES IN THE NORTHEAST COAST

	Rise/Fall,	Characteristic***	Consequences
	cm		
့ စ	50	Critical	Flooded coast area to 5 km
Up surge	65	Danger	Flooding and flooding of dams and buildings up to 10 km
n	110	Especially danger	Flooding of the coast for more than 10 km, destruction of dams and buildings
e	-50	Critical	worsening navigation conditions for small ships
Down surge	-65	Danger	Worsening of navigation conditions for small and medium-sized ships
DC	-100	Especially danger	Ships would be aground

^{*} The characteristics were computed by Hydrodynamic module MIKE 21 of Danish Hydraulic Institute. RSE "KAZHYDROMET" has the module adapted to Caspian Sea conditions. Data of sea level measurements (Fig.2-3) and pressure field numerical forecasting for 24 –120 hours were used in computation.

BS – Baltic System

The bulletin was compiled by the Department of Hydrometeorological Research of the Caspian Sea Address: 050022, Almaty, Abay Ave. 32, Tel. 2 67 52 45;

e-mail: kaspy@meteo.kz

When using materials of the bulletin the link to RSE "Kazhydromet" is obligatory

^{**} At definition of characteristic marks local conditions were considered.

^{***} Critical -50 % frequency, danger -25 % frequency, especially danger -2 % frequency. The calculation was carried out for the period 1940-2020 according to the data of Peshnoy station.